

# Wakefield/MWRA Interconnection

**Q&A** for Interconnection

Anne Malenfant P.E., PMP

July 19, 2023





## What Can We Help With Today?

- Project Overview and Phases
- Interconnection Detail
- Project Schedule
- Review and Public Comment
- Q&A





# Project Overview and Phases

#### Wakefield/MWRA Interconnection

- Taking water from Wakefield/MWRA require two parallel projects:
  - Building the physical interconnection ("Phase 1")
  - Completing the interbasin transfer process ("Phase 2") and joining the MWRA

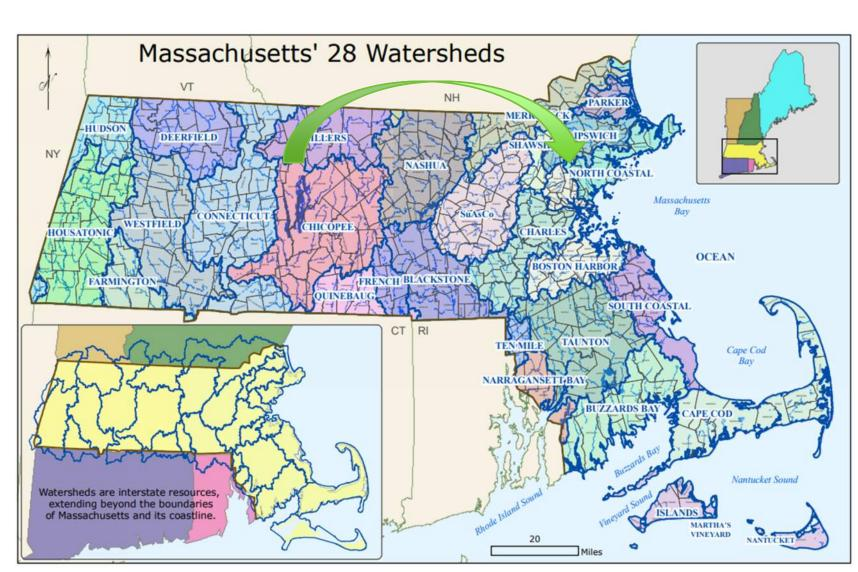
#### **Two Questions:**

- 1. What is an "interbasin transfer"?
- 2. How does one become an MWRA community?

## Process for Interbasin Transfer Act (ITA)

- Taking water from one basin to another
- Needs environmental review
- Massachusetts

   Environmental Protection
   Act "MEPA"
  - Expanded Environmental Notification Form (EENF)
  - Single Environmental Impact Report (SEIR)
- SEIK as Application for ITA
- Hearings
- Approval for ITA



Chance for public comment!

## Joining the MWRA



#### What is the process?

LCWD will be taking water from MWRA which withdraws from a different water basin

Requires review
under the
Interbasin
Transfer Act
(ITA), governed
by Water
Resources
Commission
(WRC) for
applicability,
insignificance
and approval

Demonstrate acceptance of admission to MWRA by Board of Commissioners

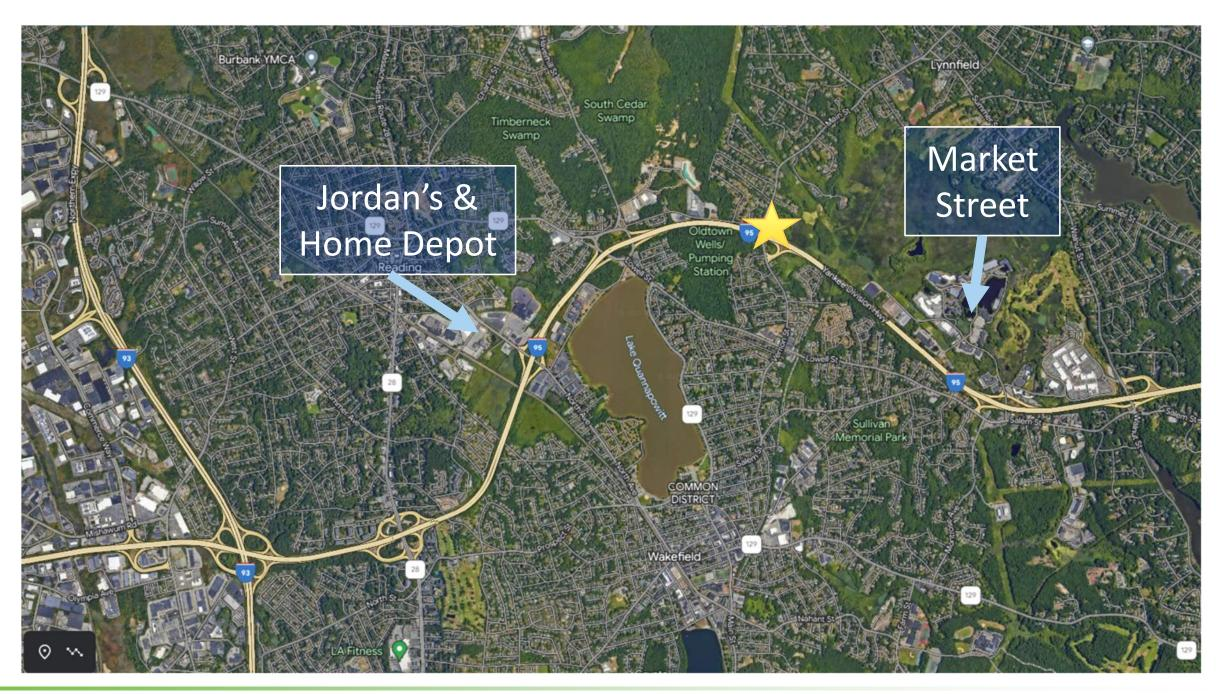
Obtain approval of the Legislature and Governor

Submit
application to
the MWRA
Advisory Board
and Board of
Directors
community



#### Interconnection Detail

## Wakefield/MWRA Interconnection - Location

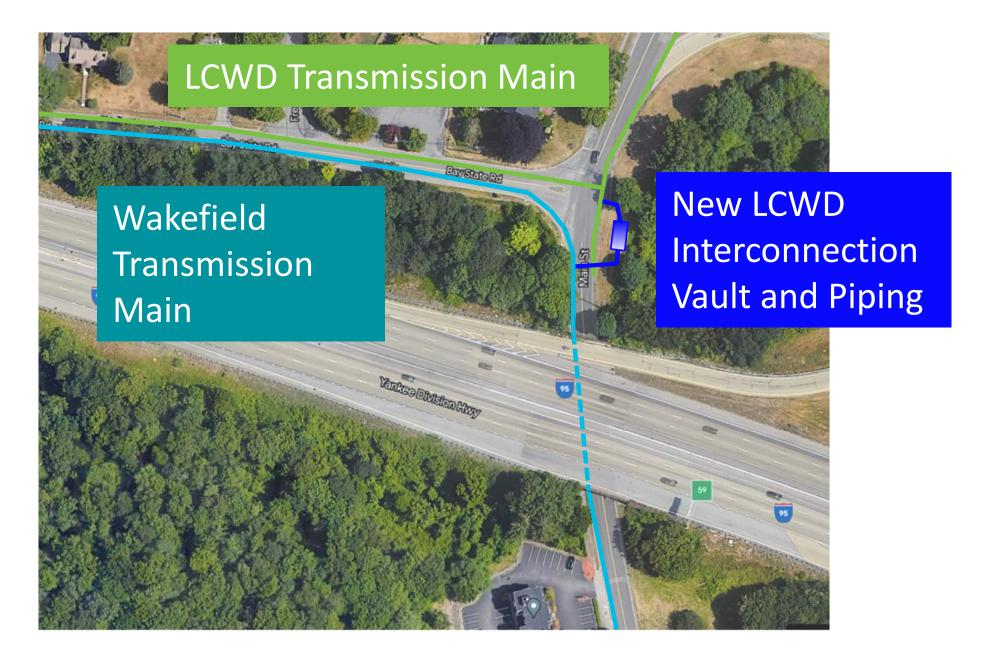


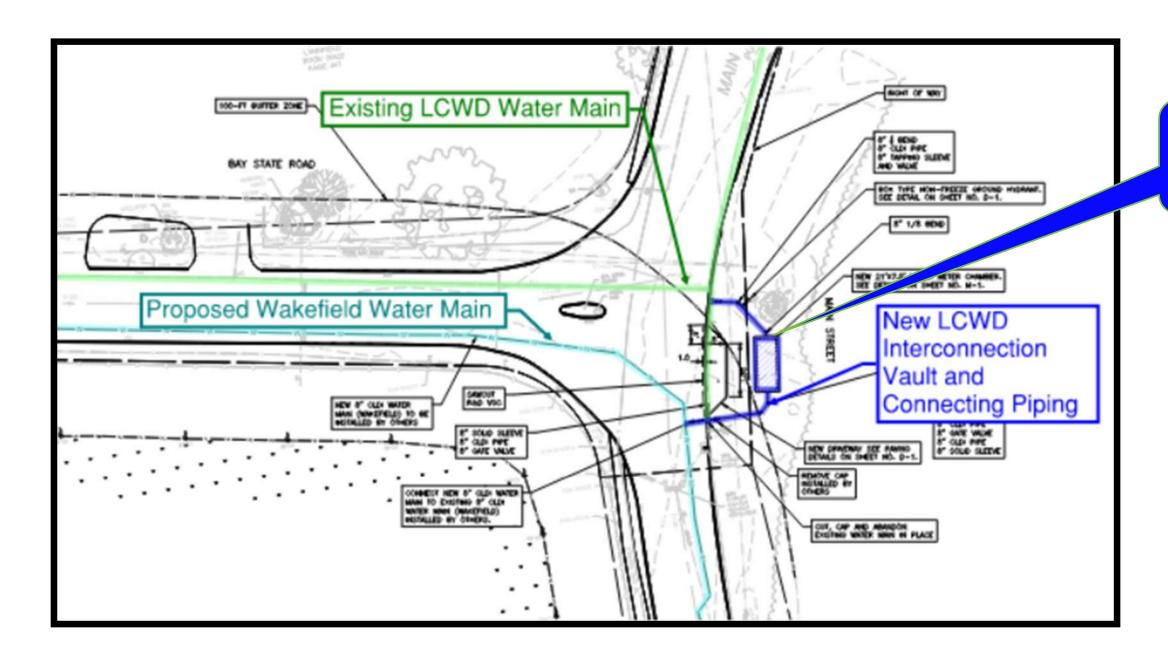
#### Phase 1

## Wakefield/MWRA Interconnection - Location



### Wakefield/MWRA Interconnection - Location





21-ft x 7.5-ft vault

- Excavation for the vault and trench for piping
- Short duration construction (2-3 months)
- Replacement of single tree to be removed
- Erosion and sediment controls



#### Minimal impact:

- Not an Area of Critical Environmental Concern,
- No rare species,
- No historical/archeological resources
- No Outstanding Water Resource within ½ mile
- No soils concern
- Not within a river corridor for Wild and Scenic Reiver



- Minimize in-road construction (majority in the shoulder)
- After completion, only see pull-out for LCWD truck and pedestal cabinet
- Flow by gravity no pumping/motors





# Schedule

#### Interconnection Schedule





## Review and Public Comment

- MEPA Process
  - Publish projects in the Environmental Monitor
  - 30 days for public comment
  - Then MEPA provides their comments/ruling



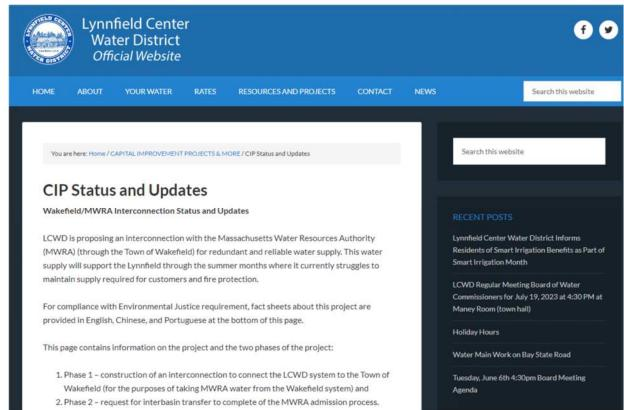
- Interconnection Project and MEPA
  - Two project phases:
    - Phase 1 construction of an interconnection to connect the LCWD system to the Town of Wakefield (for the purposes of taking MWRA water from the Wakefield system) and
    - Phase 2 request for interbasin transfer to complete of the MWRA admission process.
  - Interconnection is critical to LCWD to provide redundant emergency water supply (which can be accomplished with Phase 1 alone).

- Interconnection Project and MEPA (continued)
  - Special Review Procedure requested along with information on Phase 1, currently in public comment period (closes July 23, 2023)
  - Request is to have approval of the interconnection construction (Phase
     independent of the interbasin transfer of water (Phase 2).
  - Phase 2 (ITA) information to be submitted the end of July for the August 9, 2023 Environmental Monitor
- Communication with Environmental Justice Reference List two emails with project information sent to in project impact area (5-mile radius)

Website link for more information:

lcwd.us/capital-improvement-projects-and-more/cip-status-and-updates/

- Questions or comments on the filing can be sent to mepa@mass.gov
- Q&A today information will be provided to MEPA as part of the project documentation/review





Q&A



# Follow Up Actions

#### **Next Steps**

- CDM Smith to provide Q&A to MEPA from today's meeting
- Encourage additional public comment
- Proceed with final design for interconnection

